

Research Article

Inequality on the southwest Maya frontier: House size variations in three polities of the Rosario Valley, Chiapas

Kyle Shaw-Müller^a (10) and John P. Walden^{b,c} (10)

^aDepartment of Anthropology, University of Toronto, Toronto, Ontario, Canada; ^bMax Planck Institute for Evolutionary Anthropology, Leipzig, Germany and ^cDepartment of Anthropology, Harvard University, Cambridge, Massachusetts, United States

Abstract

Being a form of labor investment, house size is frequently analyzed as an index of socioeconomic inequality. However, datasets that lack wide-ranging residential stratigraphic information are not reliable sources of labor investment estimates. This is the case for Late Classic domestic architecture data from three polities in the Rosario Valley (modern-day Chiapas) on the southwest Maya frontier: Rosario, Ojo de Agua, and Los Encuentros. Although the sample's house size inequality generally cannot index period-specific labor investment, it may signify prestige differentiation. For each polity we generated Lorenz curves and calculated Gini coefficients for five variables representing house size (area and volume). Results resemble inequality data from low-land Classic Maya centers. We also demonstrate that the smallest, shortest-lived polity had more equal house size values, likely due to the modesty of its apical elite architecture. In contrast, the two larger, older polities were more unequal because they had substantial palaces.

Resumen

Al ser una forma de inversión laboral, el tamaño de la vivienda se analiza con frecuencia como índice de desigualdad socioeconómica. Sin embargo, los conjuntos de datos que carecen de información estratigráfica residencial amplia no son fuentes fiables de estimaciones de inversión laboral. Este es el caso de los datos del clásico tardío de tres ciudades del Valle del Rosario (actual Chiapas) en la frontera maya del suroeste: Rosario, Ojo de Agua y Los Encuentros. Aunque la desigualdad en el tamaño de las casas de la muestra no puede indexar la inversión laboral específica del período, puede significar una diferenciación de prestigio. Para cada entidad política generamos curvas de Lorenz y calculamos los coeficientes de Gini para cinco variables representativas del tamaño de la vivienda (superficie y volumen). Los resultados fueron similares a los datos de desigualdad de los centros mayas del clásico de las tierras bajas. También demostramos que el asentamiento más pequeño y de vida más corta (Los Encuentros) tenía valores de tamaño de casa más equitativos, probablemente debido a su escasez de arquitectura de élite apical. Por el contrario, los dos estados más grandes y antiguos (Ojo de Agua y Rosario) eran más desiguales porque tenían grandes estructuras palaciegas.

Since McGuire (1983) introduced the Gini coefficient to archaeology, many have assessed the method's accuracy in representing socioeconomic inequality through house size, namely as an index of labor investment (e.g., Fochesato et al. 2019; Kohler et al. 2017; Peterson and Drennan 2018; Smith et al. 2014; Šprajc et al. 2022:25). The Gini coefficient summarizes inequality among a variable's values by measuring the area between the Lorenz curve (percentages cumulatively added from lowest to highest) and a hypothetical line of equality (see more in Analysis methods below).

Corresponding author: Kyle Shaw-Müller; Email: k.shaw.muller@mail. utoronto.ca

Cite this article: Shaw-Müller, Kyle, and John P. Walden (2023) Inequality on the southwest Maya frontier: House size variations in three polities of the Rosario Valley, Chiapas. *Ancient Mesoamerica* 34, e4, 1–11. https://doi.org/10.1017/S0956536123000202

However, while mound-based residential datasets lacking stratigraphic information do not reliably index labor investment, final house dimensions may still represent the relative prestige (sensu Drennan et al. 2017) of occupants because structure size is visually impactful (Smith et al. 2014:312). Put otherwise, occupation within large, impressive residences likely confers prestige on inhabitants, irrespective of when the actual phases of construction occur. This is especially salient for societal border zones, where mounded residential structures may result from diverse construction histories. The Rosario Valley, in modern-day Chiapas, was one such frontier, where waves of Maya immigrants from the Lowlands settled new centers or were integrated into pre-existing non-Maya polities (de Montmollin 1995; Pye et al. 2016). This dynamic is similar to other Classic Maya frontiers, such as Copán (Richards-Rissetto 2023).

© The Author(s), 2024. Published by Cambridge University Press. This is an Open Access article, distributed under the terms of the Creative Commons Attribution licence (http://creativecommons.org/licenses/by/4.0/), which permits unrestricted re-use, distribution and reproduction, provided the original article is properly cited.

Our research concerns the Late Classic (A.D. 700–900) house size inequality of three Maya polities in the Rosario Valley: Ojo de Agua, Rosario, and Los Encuentros. We generated Lorenz curves and Gini coefficients for five dimensions of house size across the three polities. Many of the sample's structures were multicomponent, but because we lack data on the degree to which they were constructed in the Late Classic period, we largely take their final forms as indices of prestige differentiation, not labor investment. Our analyses reveal that house size inequality in the region resembled that of contemporaneous Maya lowland cities. Intra-valley differences are also apparent, namely more house size equality for the smallest, shortest-lived polity (Los Encuentros), due mainly to the limited development of its apical elite architecture.

Dataset background

Ojo de Agua, Rosario, and Los Encuentros were Classic Maya polities in the Greater Rosario Valley, an upper tributary of the Grijalva River, located in southeast Chiapas (Figure 1; de Montmollin 1995:22–23). The Greater Rosario Valley has two upper branches in the east, opening to a wide valley bottom in its west. Before Mayas settled the Rosario Valley, it was inhabited by Mixe-Zoqueans (or "Mizoques"), whose material culture demonstrates clear ties to the Olmec site of La Venta (Bachand and Lowe 2012; Clark 2001, 2016; Clark and Hansen 2001; de Montmollin 1995:36; Lee and Clark 2016; Lowe 1977, 1983; Pye et al. 2016:439).

A major cultural shift occurred in the Late Preclassic (300-50 B.c.), when many settlements containing lowland Maya materials emerged amidst a handful of earlier centers, due to widespread migration from the Peten (Pye et al. 2016:440). After this initial Maya expansion, there was a demographic contraction in the Early to Middle Classic periods (A.D. 200-650; Pye et al. 2016:445). Then the maximum population was reached in the Late to Terminal Classic (A.D. 650-1000), when more Maya immigrants from the Lowlands moved into the region (Agrinier 1983; Pye et al. 2016:450; Wells 2015). This influx resulted in the cultivation of agriculturally marginal hillsides (de Montmollin 1995; Pye et al. 2016:424). The area remained ethnically and linguistically diverse well into Spanish colonial times (Campbell 1988:267–270). Although this wave of immigrants possibly fled the decline of multiple lowland polities (Pye et al. 2016:450), demographic collapse finally swept through the Rosario Valley between A.D. 900 and 1000 (de Montmollin 1995:3-4).

Several archaeological projects contributed to our dataset. Early investigations included limited survey operations in the 1950s and 1960s (Lowe 1959; Lowe and Mason 1965; Shook 1956; Sorensen 1956). Thereafter, surveys and excavations of a 600 km² area were conducted along the Grijalva River (Con Uribe 1981; Gussinyer 1973; Martínez Muriel and Navarrete 1978). Another larger survey (area: 2,600 km²) followed between 1973 and 1983 (Blake et al. 2016; Bryant 1981; Lee 1984). These studies were supplemented by de Montmollin's (1987, 1989a, 1989b, 1995) systematic, intensive, full-coverage pedestrian surveys of the Greater Rosario Valley, specifically in 1983, 1988, and 1990 (survey area: 150 km²). His data were later digitized for public use (de Montmollin 2018). Among the three polities sampled from this dataset for our study, all residential structures have Late Classic components and we lack information on which have earlier components.

The largest polity and study area (70.11 km²) was Rosario, which reached its maximum extent in the Late Classic period, but had an Early Classic (A.D. 200-500) component (Agrinier 1983; Pye et al. 2016:445). Its capital, Tenam Rosario, was erected on a hilltop separate from the established settlement (de Montmollin 1989a, 1989b, 1995:220). We sampled 1,565 house groups within the study area (Table 1). Rosario was probably in conflict with the neighboring Ojo de Agua polity (de Montmollin 1995:193), which was located at a lower elevation in the flatter, wider portion of the valley floor to the west. In contrast to Rosario, Ojo de Agua's eponymous capital was occupied from the Preclassic and was surrounded by settlement (de Montmollin 1995:107, 220). Ojo de Agua's survey area was 57.21 km² and contained 1,957 sampled house groups. The Los Encuentros polity's study area, immediately to the south of Rosario, was smaller (24.7 km²) and included 561 sampled house groups. El Zapote was the main civicceremonial center of Los Encuentros, and likely purely Late Classic (A.D. 700-900; de Montmollin 1995:220).

The 2018 dataset consists largely of measurements and polygons for all recorded structures. Although house group quantities for each "site" were noted, these clusters were originally not denoted on maps, and many of them contained dozens of structures. Consequently, and to assure consistency with others in this Compact Special Section, we designated our own house groups (Table 1), placing a point for each group according to structure location and other contextual data, then assigning structures to these points via nearest neighbor analysis (sensu Thompson et al. 2022). These groups likely represent households (Hammond 1975). House groups were typically supported by plazuelas, which are artificial patio surfaces (Ashmore 1981a). Because house groups were identified remotely, we approximated plazuela areas by generating convex hulls that encompassed the structures of each group (Figure 2).

Analysis methods

We share our inequality analysis methods with all authors in this Compact Special Section (Chase et al. 2023). Lorenz curves represent the inequality of a sample by cumulatively adding values (as percentages), arranged from lowest to highest to form a curve, plotted relative to a hypothetical line of equality. The Gini coefficient summarizes inequality as the area between the line of equality and Lorenz curve: the higher the value, the more unequal (Peterson and Drennan 2018). We ran these analyses for the following variables, sampled at polity- and valley-wide scales: individual structure area; total area of structures per house group; plazuela area; individual structure volume; and total volume of structures per house group. We could not estimate the volumes of plazuelas.

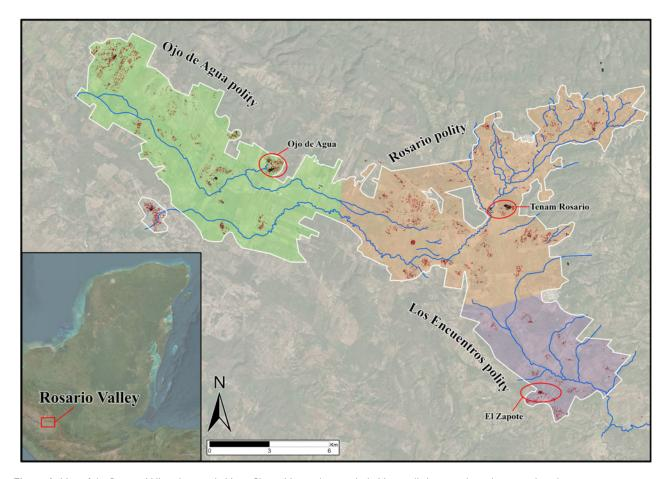


Figure 1. Map of the Rosario Valley; the sampled Late Classic Maya polities with de Montmollin's survey boundaries in white, house group points in red, and structure outlines in black. Sources: ArcGIS Pro "Imagery" basemap, Maxar; de Montmollin 2018.

The total volume and area metrics for house groups include most domestic structures in de Montmollin's (2018) dataset, in addition to two acropolis complexes from Ojo de Agua and Tenam Rosario. Acropolises are large, monumental platform complexes that contained civic-ceremonial structures and apical elite residences (de Montmollin 1995:70). Although these complexes were multifunctional, with many component structures serving domestic and public-facing purposes, they were predominantly elite residences (Folan et al. 2001; Inomata 2001:341; de Montmollin 1995:70, 93). Structures with incomplete area, volume, or height data were excluded from house group samples, where relevant. The plazuela area variable consists of convex hull areas for each house group and acropolis. Due to de Montmollin's dataset (2018) only containing total area and volume for each

acropolis (not for constituent structures) these complexes were not included in the individual structure samples. Relatedly, the platform volumes of acropolises could not be excluded from the total volumes of structures on these platforms, whereas comparable plazuela volumes could not be estimated for all other house groups; therefore, the house group volume Gini coefficient is inherently inflated. Finally, for consistency with other authors in this Compact Special Section (see Thompson et al. 2023), we excluded structures smaller than 20 m² in area from the single structure analyses. This is because mounds of 20 m² or less may not have been standalone residences, instead serving ancillary domestic functions (Ashmore 1981a:47, 1981b:369; Hammond 1975; Webster and Gonlin 1988; Wilk 1983). Given these differences, sample sizes varied widely according to variable (see Tables 2 and 3).

Table 1. Summaries of each polity.

Polity name	Sample area (km²)	House group count	Temporal component(s)	Capital name
Rosario	70.11	1565	1565 Early Classic-Late Classic	
Ojo de Agua	57.21	1957	Late Preclassic-Late Classic	Ojo de Agua
Los Encuentros	24.7	582	Late Classic	El Zapote

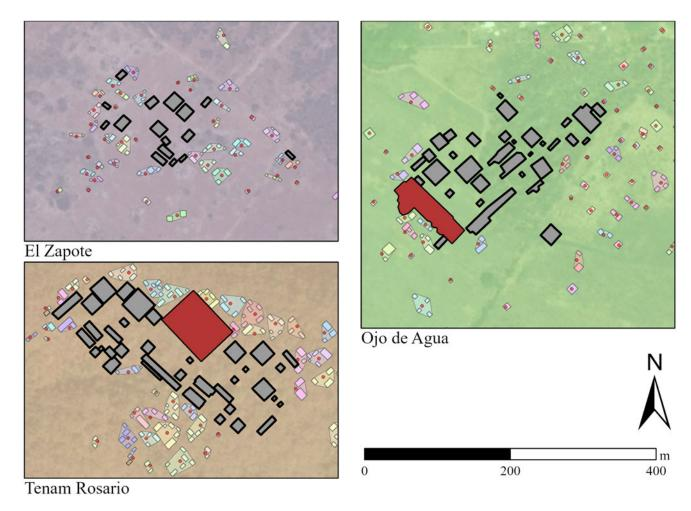


Figure 2. Maps of each polity's capital, with civic-ceremonial structures (not sampled) in grey, acropoleis in red, and surrounding house groups (opaque structures and semi-transparent plazuela convex hulls) distinguished by unique colors. Sources: ArcGIS Pro "Imagery" basemap, Maxar; de Montmollin 2018.

Table 2. The quantities and proportions of total mapped structures for each polity.

Polity name	Total mapped structures	Structures lacking complete area and volume data	House group area & volume	Individual structure area	Individual structure volume
Rosario	4639	728	74.76%	50.10%	42.63%
Ojo de Agua	4041	42	95.32%	57.63%	57.34%
Los Encuentros	1315	20	96.96%	54.68%	53.38%
Rosario Valley	9995	790	85.99%	61.18%	56.90%

Results

Confidence intervals (CIs) for corrected Gini coefficients in all samples varied widely, ranging between small intervals for individual structure areas (0.017) and massive intervals (0.300) for house group volumes (see Figure 3). Although the larger samples tend to have smaller CIs, the exceptionally large total structure volume CIs for Ojo de Agua and

Rosario are due mainly to the inclusion of *acropoleis*. These palaces numbered only one per polity, dwarfing the next largest house groups.

Overall, results show that Ojo de Agua and Rosario have the most unequal house size distributions, while those of Los Encuentros are more equal (Table 4 and Figure 3). The house group volume variables for Rosario and Ojo de Agua generated the highest Gini coefficients (0.68 and 0.63).

Table 3. Sample sizes and descriptive statistics for each variable.

		Individual structure areas (m²)	Total structure areas (m²)	Plazuela areas (m²)	Individual structure volumes (m³)	Total structure volumes (m³)
Rosario	Sample size	2324	1565	1565	1978	1565
	Mean	34.40	49.14	108.12	28.99	50.01
	Median	30	37.5	69.06	19.25	20.25
	Maximum	150	3,850	3,850	308	23,870
	Minimum	20	1.5	1.16	4	0.3
Ojo de Agua	Sample Size	2329	1957	1957	2317	1957
	Mean	40.87	58.25	110.46	27.97	46.68
	Median	34.45	43.57	74.2	18.9	21.9
	Maximum	408.5	2,600	2,600	490.2	20,020
	Minimum	20	2.55	3.14	4	0.64
Los Encuentros	Sample size	719	582	582	702	582
	Mean	34.56	52.05	142.61	23.51	32.49
	Median	31.5	44.84	109.99	16.97	22.5
	Maximum	115.8	205.36	932.99	150.66	220.26
	Minimum	20	3.4	3.57	4.18	0.68
Rosario Valley	Sample size	6115	4104	4104	5687	4104
	Mean	37.31	53.89	114.12	27.27	45.94
	Median	32	41	76.42	18.27	21.16
	Maximum	408.5	3850	3,850	490.2	23,870
	Minimum	20	1.5	1.16	4	0.3

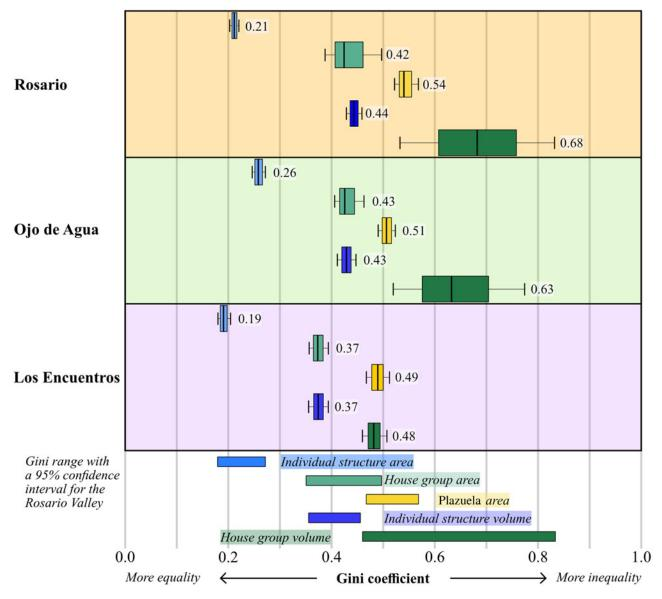


Figure 3. Box-and-whisker plots for each polity-scale Gini coefficient. Created by authors.

respectively). As explained in the section above, these high values for house group volume were inflated by the inclusion of acropolis platforms. Rosario and Ojo de Agua's areabased samples also yielded higher Gini coefficients (0.21–0.54) than those of Los Encuentros (0.19–0.49). The exception is *plazuela* area, where Rosario's higher value (0.54) has no CI overlap with that of Ojo de Agua (0.51) or Los Encuentros (0.49).

Finally, all Lorenz curves (Figure 4) were smooth, with no inflection points, except near the end. The biggest such jumps are visible in the Lorenz curves for house group volume. This pattern parallels the univariate plots that also show few substantial jumps in value, except towards the end of each curve. We have compiled our inequality data and house group polygons in an online dataset (Shaw-Müller and Walden 2023).

Discussion

Before comparing and interpreting our results, it bears explaining what architectural inequality means in this context. Because we lack stratigraphic sequences for most domestic structures, their final, Late Classic forms only provide a snapshot of architectural inequality. Therefore, from an energetics perspective (Abrams 1994), their volume or area totals cannot represent labor investment and consequent socioeconomic inequality during specific periods. Yet the final Late Classic sizes of these structures still probably indexed prestige—that is, "esteem or respect in the non-economic sphere of social relationships" (Drennan et al. 2017:54) for those inhabiting them, regardless of when they were predominantly constructed. Indeed, the height of domestic structures had a "visual effect" (Smith et al. 2014:312) that probably communicated prestige

differentiation more than the labor necessary to build them. Furthermore, ethnoarchaeological evidence from Southeast Chiapas demonstrates that Maya residential architecture quality not only correlates with economic status, but also with social status (Blake 1988:51–54).

Irrespective of whether house size variables represent social status or wealth (as labor investment), our results still resemble existing Lowland Classic Maya inequality data. The lack of inflection points in the Lorenz curves corroborate prior claims that class-based social divisions were not prominent among Rosario Valley residences (de Montmollin 1995:293). That is, in keeping with lowland Maya samples, house sizes varied along a gradient, not according to distinct social ranks (Brumfiel 1994; A. Chase 2017:35–37, 2021:249–250; D. Chase 1986:362; Chase and Chase 1996, 2011; Fash 1983; Freidel 1981; Hutson 2016:167, 2020:409–412; Masson and Pereza Lope 2005; Pohl and Pohl 1994).

Another pattern for the Rosario Valley Gini coefficients is that the volume-based values (0.37–0.68) are higher than their area-based counterparts (0.19–0.54). Volume-based Gini coefficients are also high at other Classic Maya sites, ranging between 0.54 and 0.62 for Chunchucmil, Caracol, Uxul, Uxbenká, and Ix Kuku'il (Barnard 2021:144; Chase 2017:37; Hutson and Welch 2021:820; Thompson et al. 2021:14). Copán yielded even higher volume-based Gini coefficient values than the Rosario polities, ranging between 0.65 and 0.85 (see

Richards-Rissetto 2023). In contrast, area-based Gini coefficients, such as those for *plazuela* area (0.34) at Caracol (Chase 2017:37), house lot area (0.34) at Chunchucmil (Hutson and Welch 2021:820; Magnoni et al. 2012), and individual structure area (0.44) at Palenque (Brown et al. 2012:318), are notably lower. Therefore, a key question is whether area-based or volume-based Gini coefficients more accurately reflect prestige differentiation.

In a region such as the Rosario Valley, where property sizes cannot be estimated (e.g., through houselots), areabased Gini coefficients are likely less reliable indicators of prestige and wealth differentiation. For example, ethnoarchaeological evidence from Chanal, a Maya community in southeast Chiapas, demonstrates that although the lowestand highest-status households tend to have the smallest and largest area houses on average (respectively), this relationship is not linear for the rest of the sample (Blake 1988:54). That said, single structure area Gini coefficients were exceptionally low (0.19-0.26) for Rosario samples, with very tight confidence intervals, possibly, in part, for this reason and because they lacked acropoleis and small structures (less than 20 m²). Even if outliers were included, single structures would probably not represent household prestige differentiation because ancient Maya residences typically consisted of multiple structures, such as storage buildings, ancestral shrines, and kitchens (Hammond 1975; McAnany 2013; Sheets et al. 1990; Thompson et al. 2021). Indeed, among modern Maya communities in southeast

Table 4. Gini coefficient results.

		Individual structure area (m²)	House group area (m²)	Plazuela area (m²)	Individual structure volume (m³)	House group volume (m³)
Rosario	Corrected Gini	0.21	0.42	0.54	0.44	0.68
	Gini lower boundary	0.20	0.39	0.52	0.43	0.53
	Gini upper boundary	0.22	0.50	0.57	0.46	0.83
Ojo de Agua	Corrected Gini	0.26	0.43	0.51	0.43	0.63
	Gini lower boundary	0.25	0.41	0.49	0.41	0.52
	Gini upper boundary	0.27	0.46	0.52	0.45	0.77
Los Encuentros	Corrected Gini	0.19	0.37	0.49	0.37	0.48
	Gini lower boundary	0.18	0.35	0.47	0.36	0.46
	Gini upper boundary	0.20	0.39	0.51	0.39	0.51
Rosario Valley	Corrected Gini	0.23	0.42	0.52	0.43	0.64
	Gini lower boundary	0.23	0.40	0.51	0.42	0.53
	Gini upper boundary	0.24	0.45	0.53	0.44	0.74

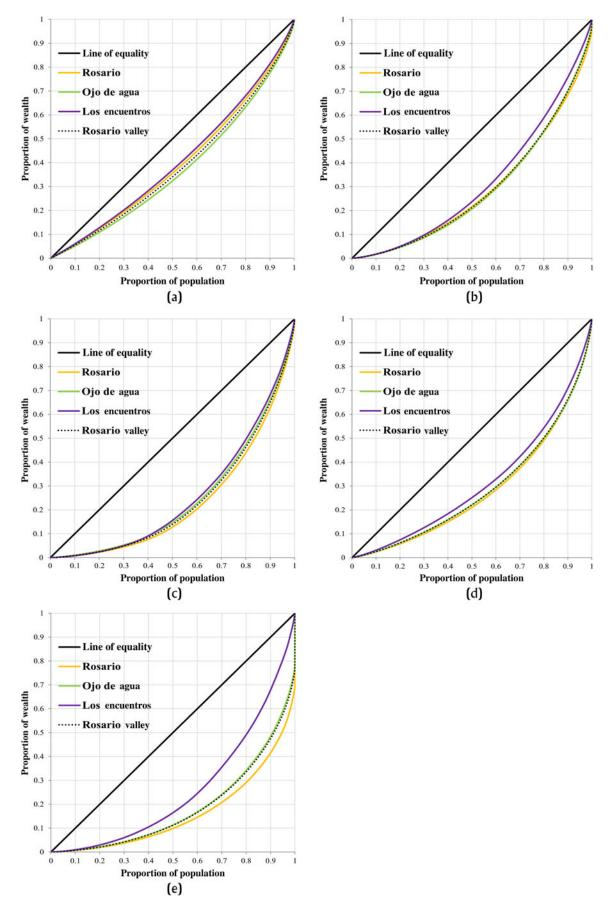


Figure 4. Lorenz curves for each variable: (a) structure area; (b) house group area; (c) plazuela area; (d) structure volume; and (e) house group volume. Created by authors.

Chiapas, at least 80 percent of households have separate kitchen structures (Blake and Blake 1988:40). Individual structure volume Gini coefficients are likely unrepresentative for similar reasons.

Likewise, plazuela area Gini coefficients (0.49-0.54) for the Rosario polities probably do not represent wealth or prestige differentiation. The Rosario polity has the highest plazuela area Gini coefficient value (0.54) because it has the largest area acropolis (3,850 m²) and smallest average plazuela areas. Ojo de Agua's plazuelas are just slightly larger, while those of Los Encuentros are much larger on average (Table 3). It bears emphasizing that because our plazuela area metric consists of convex hulls, it represents architectural size less well than estimates inferred from LiDAR or pedestrian mapping. Assuming convex hulls are accurate, however, the likeliest cultural explanation for the more spacious plazuelas of Los Encuentros is that, as multifunctional areas for everyday activities (Thompson et al. 2021:9; Vogt 2014:89), they benefit from more space to some extent, but there is a point at which plazuelas do not need to be larger to fulfill their social functions. Los Encuentros plazuelas could be so spacious and equal because many households simply had the room to expand their patios to socially useful maximums, whereas Rosario and Ojo de Agua residents did not. Therefore, the differences between Rosario Valley plazuela area statistics are probably not socially meaningful.

Of all variables, total structure volume by house group appears to yield Gini coefficients best reflecting prestige differentiation. Rosario and Ojo de Agua have much higher degrees of architectural inequality (with Gini coefficients for total structure area and volume ranging between 0.42 and 0.68) than Los Encuentros (0.37-0.48). Total house group volume is especially representative because it takes height into account (Smith et al. 2014:312). Rosario and Ojo de Agua are more unequal for this variable (Gini coefficients: 0.68 and 0.63 respectively) than Los Encuentros (0.48) because their samples include acropolises, which are immense outliers that cause wide CIs. Furthermore, we can account for lower Gini coefficients at Los Encuentros by reference to its short-lived, strictly Late Classic settlement, where labor investments can be more reliably estimated. While Los Encuentros yielded the highest median value for total house group volume (22.5 m²), it also had the lowest mean (32.49 m²); therefore, most inhabitants probably grew their houses faster because they were not involved in monument-construction projects as ambitious as those of Rosario and Ojo de Agua. De Montmollin's (1995:222) own analyses corroborate this hypothesis, demonstrating that Los Encuentros had the lowest proportion of elite architecture of the three polities.

Conclusion

The Gini coefficients and Lorenz curves for five dimensions of house size in the Rosario Valley samples demonstrate remarkable continuity with other Late Classic Maya polities: namely, a smooth gradient of architectural inequality and house group size Gini coefficients comparable to major Classic Maya centers in the Lowlands. Although the

inequality of these three polities' house size metrics is but a snapshot of architectural variability in the Late Classic, and so may only represent prestige differentiation in that period alone, aspects of economic inequality (via labor investment) can be gleaned from the Los Encuentros settlement, because it is a single component. Its sample yielded the most equal distribution of domestic architecture size in the valley, while also having the largest median for house group volume, probably because its apical elites levied less labor for monument construction. Therefore, political differences likely did exist between this short-lived Late Classic polity and the larger, well-established centers of Tenam Rosario and Ojo de Agua, for which labor investment data are more ambiguous. Relatedly, the diverse settlements of these older polities were probably characterized by more dramatic differences in household prestige, as reflected especially in the high Gini coefficient values of their visually impactful residential volume variables.

Acknowledgements. We thank Olivier de Montmollin for making the Upper Grijalva Basin dataset publicly available through the University of Pittsburgh's Comparative Archaeology Database. Likewise, we owe our gratitude to Alexander J. Martín, Hugo Ikehara, Weiyu Ran, and Faith Ruck for their work in designing and digitizing the dataset. As for the article itself, we are grateful to the three anonymous reviewers who generously offered insightful comments, improving both our analyses and prose. Finally, we are very thankful to Adrian Chase and Amy Thompson for organizing the 2022 SAA symposium in Chicago that led to this Compact Special Section, for providing the resources and guidance necessary to undertake these analyses, and for offering extensive feedback on this article.

Competing interests declaration. The authors declare none.

Data availability statement. All data will be made available through a publicly accessible online database (Shaw-Müller and Walden 2023).

Funding statement. Our research was made possible through funding from the University of Toronto, specifically for conference travel, stipends, and software licensing.

References

Abrams, Elliot Marc

1994 How the Maya Built their World: Energetics and Ancient Architecture. University of Texas Press, Austin.

Agrinier, Pierre

1983 Tenam Rosario, una posible relocalización del clásico tardío terminal maya desde el Usumacinta. In *Antropología e historia de los mixezoques y mayas: Homenaje a Frans Blom*, edited by Frans Ferdinand Blom, Lorenzo Ochoa, Thomas A. Lee, and Jay I. Kislak, pp. 241–254. Universidad Nacional Autónoma de México, Instituto de Investigaciones Filológicas, Centro de Estudios Mayas, Brigham Young University, Provo.

Ashmore, Wendy

1981a Some Issues of Method and Theory in Lowland Maya Settlement Archaeology. In *Lowland Maya Settlement Patterns*, edited by Wendy Ashmore, pp. 37–71. School of American Research Advanced Seminar Series. University of New Mexico Press, Albuquerque.

1981b Precolumbian Occupation at Quirigua, Guatemala: Settlement Patterns in a Classic Maya Center. Ph.D. dissertation, Department of Anthropology, University of Pennsylvania, Philadelphia.

Bachand, Bruce R., and Lynneth S. Lowe

2012 Chiapa de Corzo's Mound 11 Tomb and the Middle Formative Olmec. In Arqueología reciente de Chiapas: Contribuciones del encuentro celebrado en el 60° aniversario de la Fundación Arqueológica Nuevo Mundo, edited by Lynneth S. Lowe and Mary E. Pye, pp. 45–68. Papers of the New World Archaeological Foundation 72. Brigham Young University, Provo.

Barnard, Els

2021 Wealth Inequality and Market Exchange: A Household-Based Approach to the Economy of Late Classic Uxul, Campeche. Archaeological Papers of the American Anthropological Association 32 (1):143–156.

Blake, Michael

1988 Household Features and Social Processes in a Modern Maya Community. In Ethnoarchaeology among the Highland Maya of Chiapas, Mexico, edited by Thomas A. Lee and Brian Hayden, pp. 45–60. Papers of the New World Archaeology Foundation 56. Brigham Young University, Provo.

Blake, Michael, Thomas A. Lee, Mary E. Pye, John E. Clark, Barbara Voorhies, and James M. White

2016 Upper Grijalva River Basin Survey. Papers of the New World Archaeological Foundation 79. Brigham Young University, Provo.

Blake, Susan, and Michael Blake

1988 A Regional Study of Household Features in Modern Maya Communities. In *Ethnoarchaeology among the Highland Maya of Chiapas, Mexico*, edited by Thomas A. Lee and Brian Hayden, pp. 39–44. Papers of the New World Archaeology Foundation 56. Brigham Young University, Provo.

Brown, Clifford T., April A. Watson, Ashley Gravlin-Beman, and Larry S. Liebovitch

2012 Poor Mayapan. In The Ancient Maya of Mexico: Reinterpreting the Past of the Northern Maya Lowlands, edited by Geoffrey E. Braswell, pp. 306–324. Equinox Publishing, Sheffield.

Brumfiel, Elizabeth M.

1994 Factional Competition and Political Development in the New World. In Factional Competition and Political Development in the New World, edited by Elizabeth M. Brumfiel and John W. Fox, pp. 1–13. New Directions in Archaeology. Cambridge University Press, Cambridge.

Bryant, Douglas D.

1981 An Introduction and Preliminary Culture Historical Synthesis of Ojo de Agua, Chiapas, Mexico. Unpublished manuscript on file with the New World Archaeological Foundation.

Campbell, Lyle

1988 The Linguistics of Southeast Chiapas, Mexico. Papers of the New World Archaeological Foundation 50. Brigham Young University, Provo.

Chase, Adrian S.Z.

2017 Residential Inequality among the Ancient Maya: Operationalizing Household Architectural Volume at Caracol, Belize. Research Reports in Belizean Archaeology 14:31–39.

2021 Urban Life at Caracol, Belize: Neighborhoods, Inequality, Infrastructure, and Governance. Arizona State University, Phoenix.

Chase, Adrian S.Z., Amy E. Thompson, John P. Walden, and Gary M. Feinman

2023 Understanding and Calculating Household Size, Wealth, and Inequality in the Maya Lowlands. Ancient Mesoamerica. doi: 10.1017/S095653612300024X.

Chase, Arlen F., and Diane Z. Chase

1996 The Organization and Composition of Classic Lowland Maya Society: The View from Caracol, Belize. In *Eighth Palenque Round Table*, 1993, edited by Merle Greene Robertson, Martha J. Macri, and Jan McHargue, pp. 213–222. Pre-Columbian Art Research Institute, San Francisco.

2011 Status and Power: Caracol, Teotihuacan, and the Early Classic Maya World. Research Reports in Belizean Archaeology 8:3–18.

Chase, Diane Z.

1986 Social and Political Organization in the Land of Cacao and Honey: Correlating the Archaeology and Ethnohistory of the Lowland Postclassic Maya. In *Late Lowland Maya Civilization: Classic to Postclassic*, edited by Jeremy A. Sabloff and E. Wyllys Andrews V, pp. 347–377. University of New Mexico Press, Albuquerque.

Clark, John E.

2001 Ciudades tempranas olmecas. In Reconstruyendo la ciudad maya: El urbanismo en las sociedades antiguas, edited by Andrés Ciudad Ruiz, María J. Iglesias Ponce de León, and María del C. Martínez, pp. 183-210. Sociedad Española de Estudios Maya, Madrid.

2016 Western Kingdoms of the Middle Preclassic. In Early Maya States, edited by Robert Sharer and Loa Traxler, pp. 123–224. University Museum, Philadelphia.

Clark, John E., and Richard D. Hansen

2001 The Architecture of Early Kingship: Comparative Perspectives on the Origins of the Maya Royal Court. In Royal Courts of the Ancient Maya. Vol. 2: Data and Case Studies, edited by Takeshi Inomata and Stephen D. Houston, pp. 1–45. Taylor and Francis, Westview.

Con Uribe, María José

1981 Laguna Francesca. Colección Científica 100. Instituto Nacional de Antropología e Historia, Mexico City.

de Montmollin, Olivier

1987 Forced Settlement and Political Centralization in a Classic Maya Polity. *Journal of Anthropological Archaeology* 6(3):220–262.

1989a Settlement Survey in the Rosario Valley, Chiapas, Mexico. Papers of the New World Archaeological Foundation 57. Brigham Young University, Provo.

1989b The Archaeology of Political Structure: Settlement Analysis in a Classic Maya Polity. Cambridge University Press, Cambridge.

1995 Settlement and Politics in Three Classic Maya Polities. Monographs in World Archaeology 24. Prehistory Press, Madison.

2018 Upper Grijalva Basin Dataset. Comparative Archaeology Database, University of Pittsburgh, Pittsburgh.

Drennan, Robert D., Christian E. Peterson, Xueming Lu (吕学明), and Tao Li (李涛)

2017 Hongshan Households and Communities in Neolithic Northeastern China. *Journal of Anthropological Archaeology* 47:50–71. Fash, William L.

1983 Deducing Social Organization from Classic Maya Settlement Patterns: A Case Study from the Copan Valley. In *Civilization in the Ancient Americas: Essays in Honor of Gordon R Willey*, edited by Richard M. Leventhal and Alan L. Kolata, pp. 261–288. University of New Mexico Press, Albuquerque.

Fochesato, Mattia, Amy Bogaard, and Samuel Bowles

2019 Comparing Ancient Inequalities: The Challenges of Comparability, Bias and Precision. *Antiquity* 93(370):853–869.

Folan, William J., Joel D. Gunn, and María del Rosario Domínguez Carrasco 2001 Triadic Temples, Central Plazas, and Dynastic Palaces: A Diachronic Analysis of the Royal Court Complex, Calakmul, Campeche, Mexico. In *Royal Courts of the Ancient Maya*, edited by Takeshi Inomata and Stephen D. Houston, pp. 223–265. Westview Press, Boulder.

Freidel, David A.

1981 The Political Economy of Residential Dispersion among the Lowland Maya. In Lowland Maya Settlement Patterns, edited by Wendy Ashmore, pp. 371–384. University of New Mexico Press, Albuquerque.

Gussinyer, Jordi

1973 Tercera temporada de salvamento arqueológico en la Presa de La Angostura, Chiapas. Revista del Instituto de Ciencias y Artes de Chiapas

Hammond, Norman

1975 Lubaantun, a Classic Maya Realm. Peabody Museum Monographs2. Peabody Museum of Archaeology and Ethnology, Harvard University, Cambridge.

Hutson, Scott R.

2016 The Ancient Urban Maya: Neighborhoods, Inequality, and Built Form.

Ancient Cities of the New World. University Press of Florida,
Gainesville.

2020 Inequality and Social Groups. In *The Maya World*, edited by Scott R. Hutson and Traci Ardren, pp. 407–423. Routledge Worlds. Routledge, New York.

Hutson, Scott R., and Jacob Welch

2021 Old Urbanites as New Urbanists? Mixing at an Ancient Maya City. Journal of Urban History 47(4):812–831.

Inomata, Takeshi

2001 The Classic Maya Palace as a Political Theater. In Reconstruyendo la ciudad maya: El urbanismo en las sociedades antiguas, edited by Andrés Ciudad Ruíz, María Josefa Iglesias Ponce de León, and María del Carmen Martínez Martínez, pp. 341–362. Publicaciones de la

Sociedad Española de Estudios Mayas 6. Sociedad Española de Estudios Mayas, Madrid.

Kohler, Timothy A., Michael E. Smith, Amy Bogaard, Gary M. Feinman, Christian E. Peterson, Alleen Betzenhauser, Matthew Pailes, Elizabeth C. Stone, Anna Marie Prentiss, Timothy J. Dennehy, Laura J. Ellyson, Linda M. Nicholas, Ronald K. Faulseit, Amy Styring, Jade Whitlam, Mattia Fochesato, Thomas A. Foor, and Samuel Bowles

2017 Greater Post-Neolithic Wealth Disparities in Eurasia than in North America and Mesoamerica. Nature 551(7682):619– 622.

Lee, Thomas A.

1984 Investigaciones arqueológicas recientes del clásico, postclásico, y colonial maya en Chiapas: Resumen e implicaciones. *Mesa Redonda, Sociedad Mexicana de Antropología* 1:113–130.

Lee, Thomas A., and John E. Clark

2016 Chiapa de Corzo, Mound 17: Comparative Analysis of a Salvage Excavation. Papers of the New World Archaeological Foundation 80. Brigham Young University, Provo.

Lowe, Gareth W.

1959 Archaeological Exploration of the Upper Grijalva River, Chiapas,Mexico. Papers of the New World Archaeological FoundationNew World Archaeological Foundation, Orinda.

1977 The Mixe-Zoque as Competing Neighbors of the Early Lowland Maya. In *The Origins of Maya Civilization*, edited by Richard E.W. Adams, pp. 197–248. University of New Mexico Press, Albuquerque.

1983 Los olmecas, mayas, y mixe-zoques. In *Antropología e historia de los mixe-zoques y mayas: Homenaje a Frans Blom*, edited by Frans Ferdinand Blom, Lorenzo Ochoa, Thomas A. Lee, and Jay I. Kislak, pp. 125–130. Universidad Nacional Autónoma de México, Instituto de Investigaciones Filológicas, Centro de Estudios Mayas, Brigham Young University, Provo.

Lowe, Gareth W., and J. Alden Mason

1965 Archaeological Survey of the Chiapas Coast, Highlands and Upper Grijalva Basin. In Handbook of Middle American Indians, Vol. 2, edited by Gordon R. Willey, pp. 195–235. University of Texas Press, Austin.

Magnoni, Aline, Scott R. Hutson, and Bruce H. Dahlin

2012 Living in the City: Settlement Patterns and the Urban Experience at Classic Period Chunchucmil, Yucatan, Mexico. *Ancient Mesoamerica* 23(2):313–343.

Martínez Muriel, Alejandro, and Carlos Navarrete

1978 El salvamento arqueológico en el estado de Chiapas. Revista Mexicana de Estudios Antropológicos 24:229–255.

Masson, Marilyn A., and Carlos Pereza Lope

2005 Commoners in Postclassic Maya Society: Social versus Economic Constructs. In *Ancient Maya Commoners*, edited by Jon C. Lohse and Fred Valdez Jr., pp. 197–223. University of Texas Press, Austin.

McAnany, Patricia Ann

2013 Living with the Ancestors: Kinship and Kingship in Ancient Maya Society, 2nd ed. Cambridge University Press, New York.

McGuire, Randall H.

1983 Breaking Down Cultural Complexity: Inequality and Heterogeneity. Advance in Archaeological Method and Theory 6:91–142.

Peterson, Christian E., and Robert E. Drennan

2018 Letting the Gini Out of the Bottle: Measuring Inequality Archaeologically. In *Ten Thousand Years of Inequality: The Archaeology of Wealth Differences*, edited by Timothy A. Kohler and Michael E. Smith, pp. 39–66. University of Arizona Press, Tucson.

Pohl, Mary E.D., and John M.D. Pohl

1994 Cycles of Conflict: Political Factionalism in the Maya Lowlands. In Factional Competition and Political Development in the New World, edited by Elizabeth M. Brumfiel and John W. Fox, pp. 138–157. New Directions in Archaeology. Cambridge University Press, Cambridge.

Pye, Mary E., John Clark, and Michael Blake

2016 Conclusions. In *Upper Grijalva River Basin Survey*, edited by Michael Blake, Thomas A. Lee, Mary E. Pye, John E. Clark, Barbara Voorhies, and James M. White, pp. 423–460. Papers of

the New World Archaeological Foundation 79. Brigham Young University, Provo.

Richards-Rissetto, Heather

2023 Exploring Inequality at Copan, Honduras: A 2D and 3D Geospatial Comparison of Household Wealth. Ancient Mesoamerica. doi: 10.1017/ S0956536123000147

Shaw-Müller, Kyle, and John P. Walden

2023 Rosario Valley Architectural Gini Coefficient and Neighborhood Dataset.

Comparative Archaeology Database, University of Pittsburgh,
Pittsburgh.

Sheets, Payson, Harriet F. Beaubien, Marilyn Beaudry, Andrea Gerstle, Brian McKee, C. Dan Miller, Hartmut Spetzler, and David B. Tucker 1990 Household Archaeology at Ceren, El Salvador. Ancient Mesoamerica 1:81–90.

Shook, Edwin

1956 An Archaeological Reconnaissance in Chiapas, Mexico. In *New World Archaeological Foundation Publication 1*, edited by John L. Sorenson, pp. 20–37. New World Archaeological Foundation, Orinda.

Smith, Michael E., Timothy Dennehy, April Kamp-Whittaker, Emily Colon, and Rebecca Harkness

2014 Quantitative Measures of Wealth Inequality in Ancient Central Mexican Communities. *Advances in Archaeological Practice* 2 (4):311–323.

Sorenson, John L.

1956 An archaeological reconnaissance of West-Central Chiapas, México. In *New World Archaeological Foundation Publication 1*, edited by John L. Sorenson, pp. 7–19. New World Archaeological Foundation, Orinda.

Šprajc, Ivan, Aleš Marsetič, Jasmina Štajdohar, Sara Dzul Góngora, Joseph W. Ball, Octavio Esparza Olguín, and Žiga Kokalj

2022 Archaeological Landscape, Settlement Dynamics, and Sociopolitical Organization in the Chactún Area of the Central Maya Lowlands. PLOS ONE 17(1):e0262921.

Thompson, Amy E., Gary M. Feinman, and Keith M. Prufer

2021 Assessing Classic Maya Multi-Scalar Household Inequality in Southern Belize. PLOS ONE 16(3):e0248169.

Thompson, Amy E., Adrian S.Z. Chase, and Gary M. Feinman

2023 Measuring Inequality: The Effect of Units of Analysis on the Gini Coefficient. Ancient Mesoamerica. doi: 10.1017/ S0956536123000135.

Thompson, Amy E., John P. Walden, Adrian S.Z. Chase, Scott R. Hutson, Damien B. Marken, Bernadette Cap, Eric C. Fries, M. Rodrigo Guzman Piedrasanta, Timothy S. Hare, Sherman W. Horn, George J. Micheletti, Shane M. Montgomery, Jessica Munson, Heather Richards-Rissetto, Kyle Shaw-Müller, Traci Ardren, Jaime J. Awe, M. Kathryn Brown, Michael Callaghan, Claire E. Ebert, Anabel Ford, Rafael A. Guerra, Julie A. Hoggarth, Brigitte Kovacevich, John M. Morris, Holley Moyes, Terry G. Powis, Jason Yaeger, Brett A. Houk, Keith M. Prufer, Arlen F. Chase, and Diane Z. Chase

2022 Ancient Lowland Maya Neighborhoods: Average Nearest Neighbor Analysis and Kernel Density Models, Environments, and Urban Scale. *PLOS ONE* 17(11):e0275916.

Vogt, Evon Z.

2014 Zinacantan: A Maya Community in the Highlands of Chiapas. Reprint. Harvard University Press, Cambridge.

Webster, David, and Nancy Gonlin

1988 Household Remains of the Humblest Maya. Journal of Field Archaeology 15(2):169–190.

Wells, Shelley Lorraine

2015 Grave Matters: A Presentation and Comparative Analysis of the Late Classic Burials from Guajilar, Chiapas, Mexico. Unpublished master's thesis, Department of Anthropology, Brigham Young University, Provo.

1983 Little House in the Jungle: The Causes of Variation in House Size among Modern Kekchi Maya. Journal of Anthropological Archaeology 2(2):99–116.